
AUSCIN













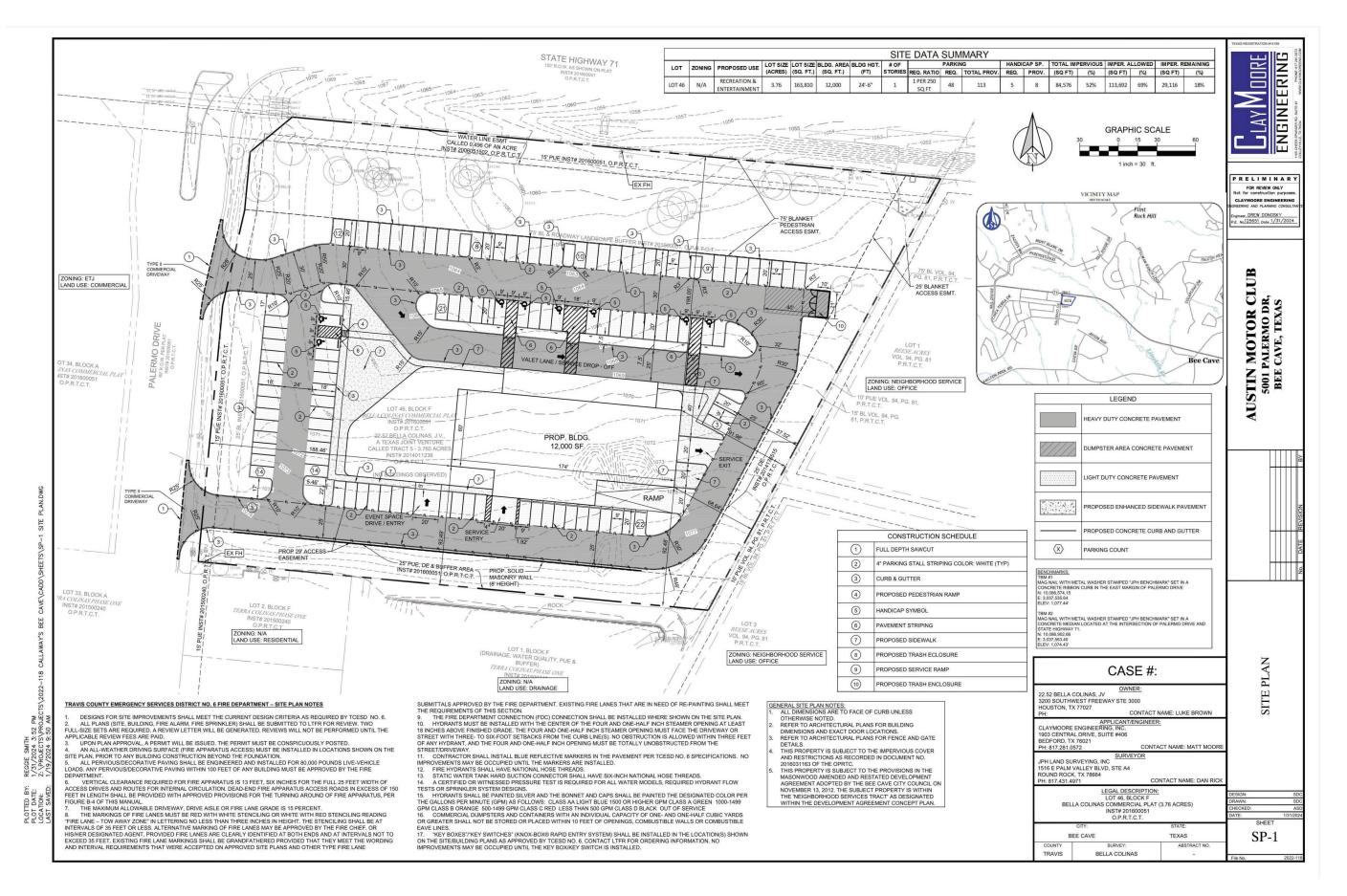






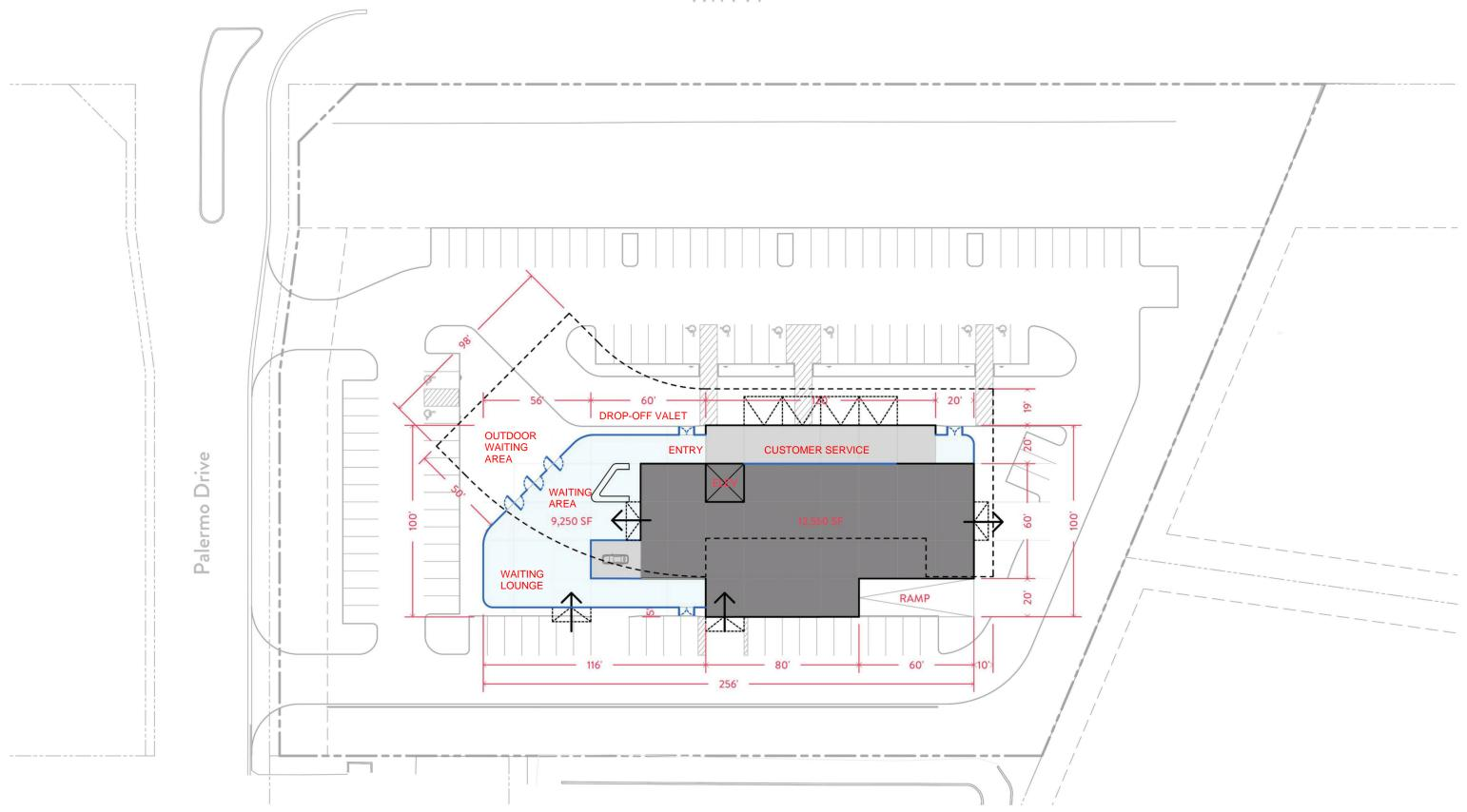






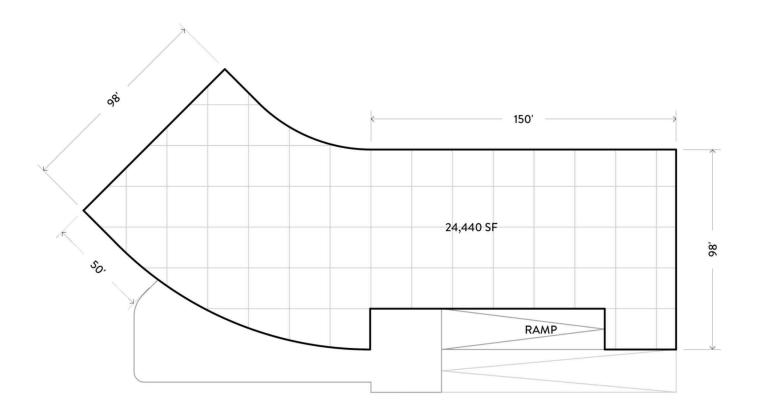
Civil Site Plan



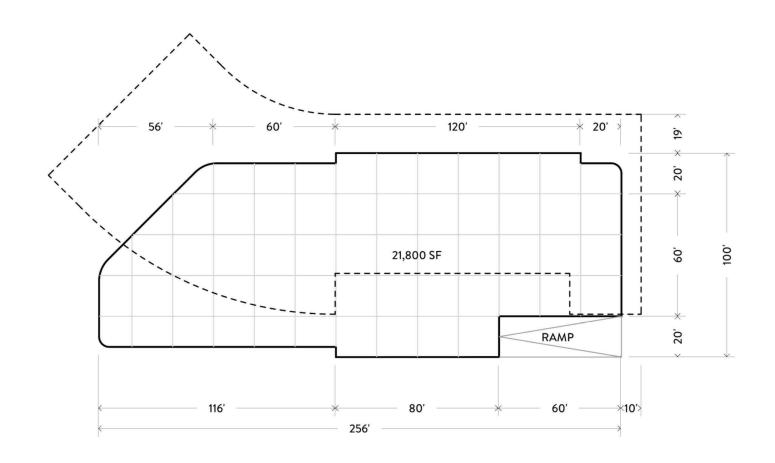




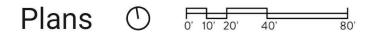
RIOS

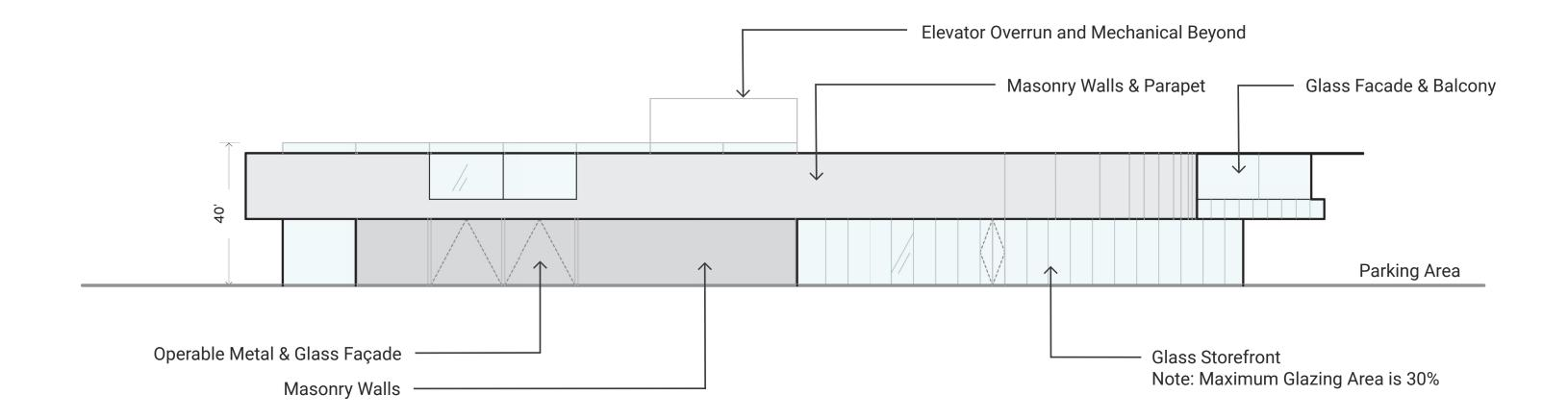


Level 2



Level 1

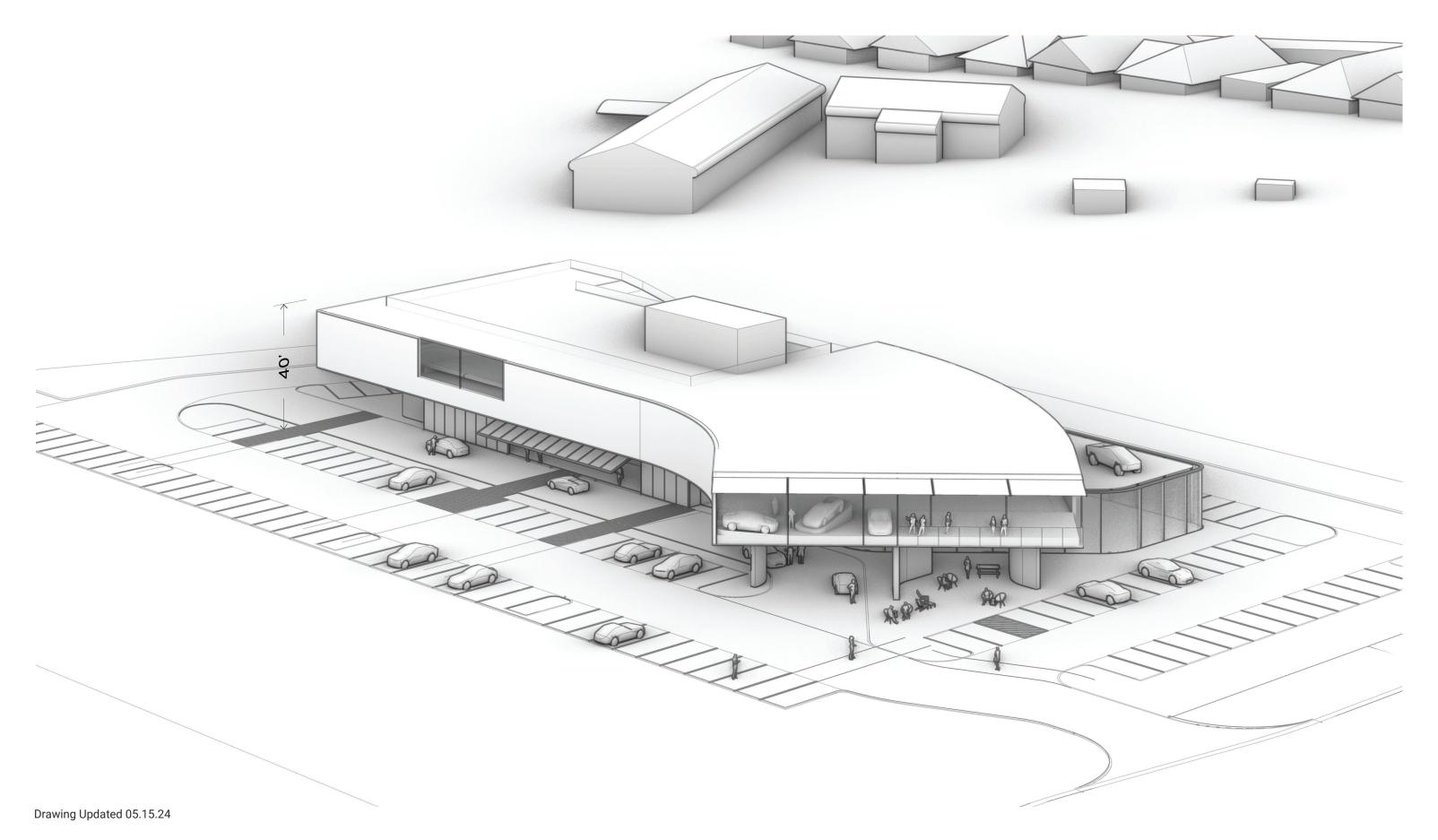




Drawing Updated 05.15.24

North Elevation O' 10' 20' 40' 80'





Materials

RIOS



Drawing Updated 05.15.24

Concept Render

